Ar Rihiya Village Profile



Prepared by



The Applied Research Institute - Jerusalem

Funded by





Acknowledgments

ARIJ hereby expresses its deep gratitude to the Spanish Agency for International Cooperation for Development (AECID) for their funding of this project through the Azahar Program.

ARIJ is grateful to the Palestinian officials in the ministries, municipalities, joint services councils, village committees and councils, and the Palestinian Central Bureau of Statistics (PCBS) for their assistance and cooperation with the project team members during the data collection process.

ARIJ also thanks all the staff who worked throughout the past couple of years towards the accomplishment of this work.

Background

This booklet is part of a series of booklets, which contain compiled information about each city, town, and village in Hebron Governorate. These booklets come as a result of a comprehensive study of all localities in Hebron Governorate, which aims at depicting the overall living conditions in the governorate and presenting developmental plans to assist in developing the livelihood of the population in the area. It was accomplished through the 'Village Profiles and Azahar Needs Assessment'; a project funded by the Spanish Agency for International Cooperation for Development (AECID) and the Azahar Program.

The 'Village Profiles and Azahar Needs Assessment' was designed to study, investigate, analyze and document the socio-economic conditions and the needed programs and activities to mitigate the impact of the current unsecure political, economic and social conditions in Hebron Governorate with particular focus on the Azahar program objectives and activities concerning water, environment, and agriculture.

The project's objectives are to survey, analyze and document the available natural, human, socioeconomic and environmental resources, and the existing limitations and needs assessment for the development of the rural and marginalized areas in Hebron Governorate. In addition, the project aims at preparing strategic developmental programs and activities to mitigate the impact of the current political, social, and economic instability with the focus on the agricultural sector.

All locality profiles in Arabic and English are available online at http://proxy.arij.org/vprofile/

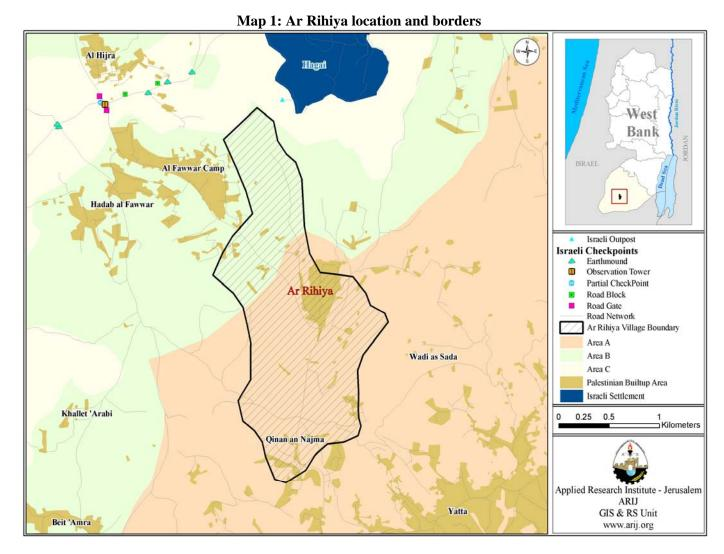
Table of Contents

Location and Physical Characteristics	4
History	5
Religious and Archaeological Sites	5
Demography and Population	6
Education	
Health Status	8
Economic Activities	8
Agricultural Sector	10
Institutions and Services	12
Infrastructure and Natural Resources	12
Impact of the Israeli Occupation	13
Development Plans and Projects	13
Locality Development Priorities and Needs	14
References	15

Ar Rihiya Village Profile

Location and Physical Characteristics

Ar Rihiya is a Palestinian village in Hebron Governorate, located 12 km south of Hebron City in the southern part of the West Bank. It is bordered by Wadi As Sada (Yatta) to the east, Hadab al Fawwar village to the north, Deir Razih village (Dura) to the west, and by Qinan An Najma from south direction (See map 1).



The total area of Ar Rihiya village is 6,000 dunums, of which 750 dunums are classified as a Palestinian built-up area, 5,000 dunums are agricultural lands, and Israeli Forces have confiscated about 400 dunums.

Ar Rihiya village is located in a mountainous area at an elevation of 707 m above sea level. The mean annual rainfall in the village is 374 mm, the average annual temperature is 16 °C, and the average annual humidity is 61% (ARIJ GIS).

Ar Rihiya is considered a rural area as it meets the criteria relevant to rural areas. A Village Council, established in 1997, governs the village. Currently, the Council consists of nine members, with three paid employee. Its main duties include local oversight of social welfare and infrastructural services.

History

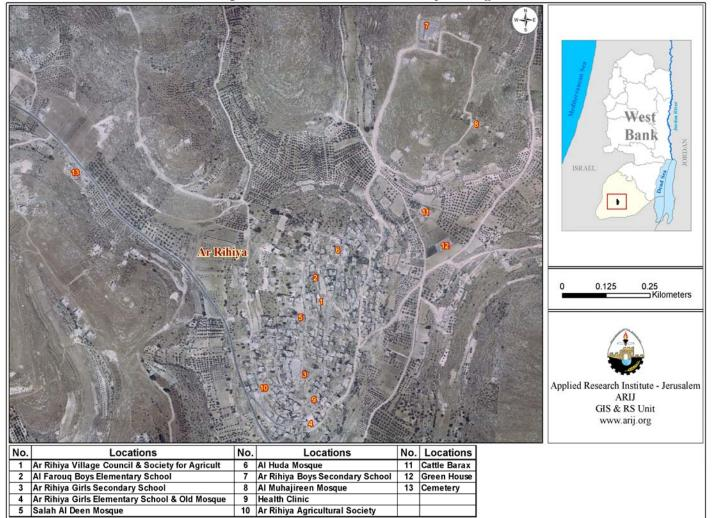
Ar Rihiya village dates back to the Canaanite and Byzantine periods, deriving its name from "Rihan" (ريحان), the name of the ancient owner of the village lands. Current village inhabitants are all descendents of Iraqi Kurds.



Religious and Archaeological Sites

Ar Rihiya Old Mosque, Salah Al Deen Mosque, Al Huda Mosque, Al Muhajireen Mosque are the only centers of community worship in the village.

Al Housh Area is considered as an archeological site, though it is not put to good recreational or tourist use. (See map 2).



Map 2: Main locations in Ar Rihiya village

Demography and Population

According to the Palestinian Central Bureau of Statistics (PCBS) Census in 2007, the total population of Ar Rihiya was 3,949 inhabitants, of whom 2,066 were males and 1,883 were females. There were 511 households living in 519 housing units in the village and the average household size was 7.7 people.

Age Group and Gender

Census 2007 results for Ar Rihiya village showed the distribution of the population in terms of age group and sex, demonstrating that 51.6% of the total population is less than 15 years of age, 45.7% is in the 15-64 age groups and 2.7% is 65 years and above. The sex ratio in the village was 110 males for every 100 females, with males constituting 52.3% of the population and females constituting 47.7%.

Families

There are main seven families and several smaller families living in Ar Rihiya village, which are: Al Toubasy, Al Hallaq, El Heresh, Abu al Halawah, As Sous, Al Qurr, An Najjar, and other families,.

Education

According to the results of the PCBS, Population, Housing and Establishment Census-2007, 227 persons (9.4% of the population) were illiterate, of whom the majority were female, who constituted 76.7% of the illiterate population. Of the literate population, 18.1% read and write, 26% completed elementary education, 31.4% completed preparatory education, 10.6% completed secondary education, 1.1% has associate diploma and 3.4 had a specialized academic degree (See table 1).

Ta	Table 1: Ar Rihiya population (10 years and above) by sex and educational attainment												
S e x	Illiterate	Can read & write	Elementary	Preparatory	Secondary	Associate Diploma	Bachelor	Higher Diploma	Master	Not stated	Total		
M	53	223	314	421	160	22	61	-	6	_	1,260		
F	174	214	312	336	97	4	14	1	-		1,152		
$\overline{\mathbf{T}}$	227	437	626	757	257	26	75	1	6		2,412		

Source: PCBS, May 2009. Population, Housing and Establishment Census-2007, Final Results

The field survey conducted in 2007 showed that there were four governmental schools in Ar Rihiya village, two for males and two for females. The number of schools by name, stage, sex and supervising authority shows in table 2.

Table	Table 2: The schools in Ar Rihiya by name, stag, sex and supervising authority										
No.	School name	Stage	Sex	Supervising Authority							
1	Ar Rihiya Boys Secondary School	Secondary	Male	Governmental							
2	Al Farouq Boys Elementary School	Elementary	Male	Governmental							
3	Ar Rihiya Girls Secondary School	Secondary	Female	Governmental							
4	Ar Rihiya Girls Elementary School.	Elementary	Female	Governmental							

Ministry of Higher Education data revealed that at the end of the 2006/2007 scholastic year there were 47 classes, 63 teachers and 1,386 Students in Ar Rihiya (See table 3).

Table 3: No	of Schools, Classes and	Students by Sex in	Ar Rihiya village (2006-2007)
		Government	Total
Male	No. of Schools	2	2
	No. of class	28	28
	No. of Teachers	38	38
	No. of Students	836	836
Female	No. of Schools	2	2
	No. of class	19	19
	No. of Teachers	25	25
	No. of Students	550	550

Source: Ministry of Higher Education – Hebron Directorate -2006/2007

The data also indicated that "Ar Rihiya Society for Social Development Kindergarten" was the only kindergarten in the village, providing pre-school co-education. In 2005/2006, it served 75 children, of which 38 were males and 37 were females.

The village, however, suffers from numerous problems in the educational sector, including a lack of classrooms, and the need to build a new elementary school for the girls, as the government is currently renting the school facilities.

Health Status

There are three medical facilities in Ar Rihiya: a medical center supervised by Ar Rihiya Charitable Society, a Mother and Child Care Center run by the Palestinian Ministry of Health and a private dentist clinic. The village lacks clinics, ambulances and pharmacies, and other needed medical facilities lie around 2.5 and 7 km from Ar Rihiya to Yatta and to Hebron City, respectively.

The village officials state that Ar Rihiya needs full-time doctors to provide medical diagnosis and treatment for the village's patients, in addition to a massive need for a well-equipped maternity hospital.

Economic Activities

Residents of Ar Rihiya village are largely dependent upon the Israeli labor market, with this sector comprising 60% of Ar Rihiya's labor force. A significant portion, 35%, also depends on agricultural activities; the remaining 5% is employed in the public and private sectors. Two factories, a toilet paper production factory and a washing liquid factory, along with commercial institutions, including fifteen groceries, one clothing shop, a butcher, a blacksmith, a carpentry workshop and four service shops, serve as the economic base of the community. (see figure 1).

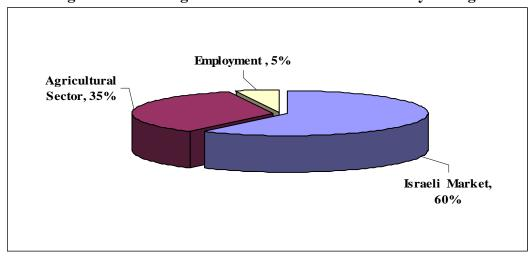


Figure 1: Percentage of economic activities in Ar Rihiva village

Based on a survey conducted in 2007 by ARIJ in Hebron localities, the social groups most affected by Israeli procedures are: 1) Workers that had previously worked in the Israeli labor market, 2) Small-holder farmers, 3) Families with six individuals and more and 5) Small-holder traders.

Labor Force

According to the PCBS, Population, Housing and Establishment Census in 2007, 2,412 people were in the working age group (10 years and above); of these, 681 people were economically active, of whom 71.5% were employed. There were 1,726 non-economically active persons in the village, of which 50% were students, 39.3% were housekeeping and 10.1% were unable to work, Females were over-represented in the non-economically active sector as housekeeping, see table 4.

Ta	able 4: Ar	Rihiya popula	ation (10 years a	nd abov	ve) by sex	and activ	vity statu	S				
S		Economica	ally Active			N	ot Econom	ically Active			Not	
e x	Employed	Unemployed	Unemployed (Never worked)	Total	Student	House keeping	Unable to work	Not working & not looking for work	Others	Others Total		Total
M	472	98	91	661	497	2	87	5	5	596	3	1,260
F	15	1	4	20	365	676	87	•	2	1,130	2	1,152
T	487	99	95	681	862	678	174	5	7	1,726	5	2,412

Source: PCBS, May 2009. Population, Housing and Establishment Census-2007, Final Results

Agricultural Sector

As mentioned earlier, Ar Rihiya village lies on a total area of 6,000 dunums, of which 5,000 dunums are considered agricultural lands, 4,950 dunums of which are already cultivated. Five hundred dunums of land within Ar Rihiya borders are suitable for reclamation.

Table 5: Lan	Table 5: Land Use in Ar Rihiya village (dunum)												
Total Area													
	Uncultivated	Cultivated	Area	Area	Rangelands								
	Area	Area											
6,000	50	4,950	750	10	240								

Source: Palestinian Ministry of Agricultural (MoA), 2006

Palestrinar Well
Ar Rhiya Vilage Boundary
Landuse Landoner Type
Person of the Commercial and Transport Unit Palestrian Built-up Area

Applied Research Institute - Jerusalem ARJ Gis & R St Unit www.artj.org

O 0.25 0.5 1 Kilometers

Map 3: Land use/land cover in Ar Rihiya village

There is one dunum of greenhouses used for growing cucumbers.

Table 6 shows the different types of rain-fed and irrigated open cultivated vegetables in the village of Ar Rihiya. The rain-fed fruity vegetables are the most cultivated covering an area of about 83 dunums. The most common vegetables cultivated within this area are tomatoes, squash and snake cucumber (Faqous).

Table	e 6: Tota	al area	of rain	fed an	d irriga	ted o	pen cı	ultivate	d veget	ables ii	n Ar Rihiya village (dunum)
Fruit	•		Leafy		Green		Bulbs		Other		area
veget	vegetables		vegetable		legumes				vegetables		
Rf			Irr.	Rf	Irr.	Rf	Irr.	Rf	Irr.	Rf	Irr.
76	76 7 5 0		5	25	0	0	5	3	91	35	

Rf: Rain-fed, Irr: Irrigated

In the village of Ar Rihiya, there is a total area of 4,965 dunums planted with olive trees. Other trees panted in the area are mostly almond trees, fig trees and grape vines.

Table	7: To	otal ar	rea of h	ortic	ulture a	ınd ol	ive tree	e in Ar	Rihiy	a villag	ge (du	num)	
Olives		Citrus		Stone- fruits		Pome fruits		Nuts		Other fruit		Total area	
Rf	Irr	Rf	Irr	Rf	Irr	Rf	Irr	Rf	Irr	Rf	Irr	Rf	Irr
620	0	0	0	48	0	7	0	75	0	270	0	1,026	0

Rf: Rain-fed, Irr: Irrigated

Table 8 shows the total field crops cultivated in the village of Ar Rihiya. Cereals, in particular, wheat and barley, are the most cultivated crops covering approximately 1,950 dunums.

Table	Table 8: Total area of field crops in Ar Rihiya village (dunum)																
Cereals		Bulbs				Oil Total crops seeds		Forage crops		Stimulating crops		Other crops		Total area			
Rf	Irr	Rf	Irr	Rf	Irr	Rf	Irr	Rf	Irr	Rf	Irr	Rf	Irr	Rf	Irr	Rf	Irr
3,605	0	30	0	193	0	0	0	0	0	450	0	5	0	0	0	4,283	0

Rf: Rain-fed, Irr: Irrigated

Data collected from Ar Rihiya Village Council in 2007 indicated that the village residents depended on livestock rearing, such as sheep and goats, in addition to beehives and dairy production. The data indicated that around 90% of households were rearing and keeping domestic animals.

Table 10: Livesock in Ar Rihiya village												
Cows* Sheep Goats Camels Horses Donkeys Mules Broilers Layers Bee Hives												
0	1,000	1,200	0	3	30	0	0		28			

^{*}Including cows, bull calves, heifer calves and bulls

The seven km of agricultural roads in the village are presently only used by animals; the village needs to rehabilitate these roads in order to serve well the agricultural activities.

Farmers of the Ar Rihiya village are involved and registered in agricultural societies. There are two main agricultural societies in the village; Ar Rihiya Society for Agricultural Development, sponsored by Mohammed Jaber As Sous, and Ar Rihiya Agricultural Society, ruled by Mohammad Ali Al Toubasy.

The main obstacles that face the agricultural sector development in the village are the high prices of animal feed, the lack of capital, and unsuitability of the roads leading to the agricultural lands.

Institutions and Services

There are three main institutions in Ar Rihiya providing infrastructural and social welfare services to residents. These institutions include Ar Rihiya Village Council, Ar Rihiya Society for Agricultural Development, and Ar Rihiya Agricultural Society.

Infrastructure and Natural Resources

Telecommunication Services: Approximately 30% of Ar Rihiya housing units are connected to a telecommunication network.

Water Services: Ar Rihiya connected to a water network provided by the Palestinian Water Authority through the Yatta Well in 1985; all housing units in the village are connected to a water network. Alternative water resources include cisterns and a water reservoir with a capacity of 300 cubic meters, located within the community itself.

Electricity Networks: Since 1985, the Israeli Electric Company (Al Qutriya) has been the major provider of electrical energy to Ar Rihiya, where all housing units are connected to the network. However, the village suffers from the weak electric current.

Sewage Disposal Facilities: There is no sewage disposable network in Ar Rihiya and the bulk of domestic and wastewater is discharged and disposed of in cesspits.

Solid Waste Collection Services: Joint Services Council owned trucks, which transport the waste to Ad Deirat dumping site, owned by the Joint Services Council and located 10 km from the village, collects solid wastes in the village daily. The waste is disposed through burning or burying.

The village suffers from environmental pollution from Wad Abu Al Samen wastewater, in addition to tree uprooting caused by the Israeli forces.

Transportation Facilities: Public transportation in Ar Rihiya village consists of three public buses and a taxi office, serving to transport people between Ar Rihiya and the nearby villages and cities. However, it is an underdeveloped system due to the shortage in taxis number; travelers also face challenges posed by flying Israeli checkpoints located around the village.

There are few kilometers of roads in the village, with four km of well-kept paved main road, a one km paved link road, and seven km of agricultural roads, which are unpaved and in need of rehabilitation.

Impact of the Israeli Occupation

The Israeli settlement of Hagai, occupying 1,500 dunums of land borders Al Rihiya village from the north, as well as the Ze'eivi military site, 400 dunums, also bordering the village from north.

Development Plans and Projects

Since 2004, Ar Rihiya Village Council has implemented four projects for development of the village's infrastructure. The project funded by outside donors, which included:

Table	Table 11: Development plans and projects in Ar Rihiya village										
No.	Project name	Type	Funded by								
1	Open agriculture roads-2005	Agricultural	Charitable Societies Union								
2	Paved internal roads -2006	Infrastructure	Islamic Development Bank - PECDAR								
3	Water reservoir -2007	Water	ICRC								
4	Construction cisterns, plastic	Economics	ARIJ								
	houses and home gardens										

Locality Development Priorities and Needs

According to Ar Rihiya Village Council, the village is suffering from shortages in infrastructural development and social services. Table 12 below summarizes development priorities and needs in the village.

Table	e 12: Development priorities and needs fo	r Ar Rihiya	village			
No.	Sector	Strongly Needed	Needed	Moderately Needed	Not Needed	Notes
	I	nfrastructur	al Needs			
1	Opening and Pavement of Roads	*				7 km
2	Construction of New Water Networks				*	
3	Rehabilitation of Old Water Networks				*	
4	Construction of Water Reservoirs				*	
5	Extending the Water Network to cover New Built up Areas	*				One km
6	Construction of a Sewage Disposal Network	*				
		Health N	eeds			
1	Building of New Clinics or Health Care Centres	*				
2	Rehabilitation of Old Clinics or Health Care Centres			*		
3	Purchasing of Medical Equipment and Tools	*				
		Educational	Needs			
1	Building of New Schools	*				elementary & secondary
2	Rehabilitation of Old Schools		*			
3	Purchasing of New Equipment for Schools	*				
		Agriculture	Needs			
1	Rehabilitation of Agricultural lands	*				500 dunums
2	Building Cisterns	*				40 cisterns
3	Construction of Barracks for Livestock	*				4 barracks
4	Veterinary Services	*				
5	Seeds and Hay for Animals	*				
6	Rehabilitation of Greenhouses				*	
7	Field Crops Seeds	*				
8	Plants and Agricultural Supplies	*				

References:

- Applied Research Institute Jerusalem (ARIJ). *GIS Database*. 2006-2009.
- Ministry of Agriculture. Agricultural Status Database in Hebron Governorate. 2006.
- Ministry of Higher Education. *Educational Status Database*. 2006-2007.
- Palestinian Central Bureau of Statistics. *Population, Housing and Establishment Census- Final Results.* Ramallah, Palestine. 1997 -2007.